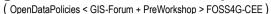




GI2012 - Open Data Policies

Digital GeoINSPIRE'd Europe 2020

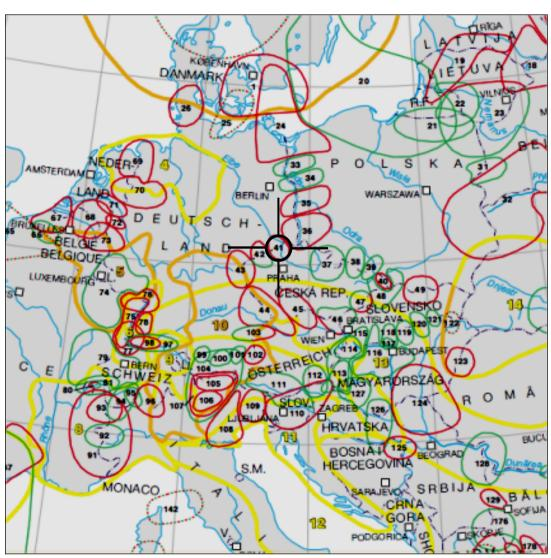




GI2012 - ODP

(GI2012-X-BORDER-OPENDATAPOLICIES-FORUM)

OPEN CALL FOR PRESENTATIONS



EUROPEAN BORDER REGIONS - MAP © COURTESY BY AEBR, 2011 (Compiled 2007 at IfL)

18. / 19. MAI 2012 DRESDEN

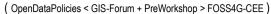
GI2012 © IGN e.V.





GI2012 - Open Data Policies

Digital GeoINSPIRE'd Europe 2020





GI2012-OpenDataPolicies - Motivation & Conception

CCSS (Praha) and IGN (Dresden) are non-profit Associations focused on Cross-border collaboration on awareness, education, training and european research. For the first time CCSS is planning the conference FOSS4G-CentralEastEurope (CEE), while this year IGN is celebrating the GI2012-OpenDataPolicies-Forum, e.g. it will be already the 12th Annual geospatial event - the "12. Sächsisches GIS-Forum".

The **GI2000-Strategy-Seminars** started at former Bildungswerk Ost-West (BOW, now FAA) in Dresden / Saxony. Nowadays, 12 years later, after the approval by European Commission of Directives PSI (2003/98/EC) and INSPIRE (2007/2/EC) we have decided to support **open governments and open data policies** by transposing of PublicSectorInformation (PSI) and OpenSourceGeo **awareness and expertise** in close cooperation with our partner CCSS organizing the conference FOSS4G-CEE in Prague.

The **GI2012-X-border-ODP-FORUM** in Dresden with international participation of European keynoters and speakers from the PSI, OGC, OSGeo and OSM communities is targeting on **open data policies and strategies** set by European Commission's Directives on Public Sector Information (PSI), as well as on Infrastructures of Spatial Information for Europe (INSPIRE), following the "Europe 2020 Strategy" and "Digital Europe 2020" Action Plan, especially under the aspect of the **OpenDataStrategy Decision taken by EC at December 12th, 2011** and its decision on **Revision of the Directive on re-using PSI planned at June 2012.**

G12012 – THE CROSS-BORDER OPEN DATA POLICIES – FORUM

Therefore, you are kindly invited to participate at this GI2012-X-border-ODP-Forum to be held in Dresden at May 18/19, 2012, either as an active Keynote speaker, Presenter of a paper and/or a Poster, or as a passive Participant interested in progress of EU-Directives PSI and INSPIRE for harmonization of Data, Services, Apps & Portals, especially in Cross-border EUROPE OF REGIONS. The Prague FOSS4G-CEE conference focus (Free and Open Source Software for Geo in Central and East Europe) has a broad, comprehensive orientation, while the GI2012-ODP-Forum will be concentrated on actual problems of open access to and free re-use of public DATA in its local, regional, cross-border and trans-national GeoINSPIRE'd context (Open Public Sector Information, Open Government Data, Open Services, OpenStreetMap, Open Standards, OGC, OSGeo etc.)!!

New decisions made in FI, FR, NL, UK to [open geotopographic reference data] are a primer for Europe2020!

This OPEN Call for Presentations & Posters invites existing and developing local, regional, national and transnational OPEN GOV & OPEN DATA solutions freely available in GEO+ENVIRO+SPATIO information sectors and presenting the *transformation*, *harmonization* and *integration* of data and services into more complex SDI/GDI. The "know-how" of FOSS4Geo, OSGeo and OSM project developers should be shared and discussed. The Experts in the field of Geomatics and Applied Geoinformatics, Managers of OPEN Geoportals and Infrastructures for Spatial Information are invited and welcomed for presentations! The re-use of OPEN Public Sector Information (PSI) and development of OPEN Infrastructures for Spatial Information in Europe (INSPIRE) are strategic opportunities for more than 200 EUROPEAN BORDER REGIONS. The importance of the re-use of "borderless" Bmaps, Gmaps, OpenStreetMap (OSM) for applications should be highlighted too!

The Goal of GI2012-ODP-Forum is to share information, knowledge, and expertise, to learn from PSI, OSGeo, OSM and SDI "best practices", as well as to exchange and discuss European awareness, education and research projects, introducing innovative OPEN geomatics technologies, demonstrating cost-benefit of open software and data approaches as well discussing frameworks for an open European Location Framework (ELF) policies, structures and technologies behind OPEN PSI & INSPIRE processes. Therefore, the GI2012-X-border-OpenDataPolicies-Forum will be preparing the methodological base for the event of FOSS4G-CEE conference in Prague, to be held immediately after the Dresden OpenDataPolicies workshops.





22./23.05.

09:00

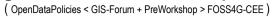
GI2012 - OpenDataPolicies

Digital GeoINSPIRE'd Europe 2020









Interactive AGENDA: Dresden (18./19.05.2011) <> Praha (20./23.05.2011)

		,	*
DATE	TIME	GI2012-X-border-OpenDataPolicies AGENDA	INFORMATION
13.05 20.05.2012	Private !	[42th International DIEXIELAND-JAZZ-Festival]	[Dresden - City]
17.05.2012	19:00 20:00	Arrival of Keynote Speakers & Accomodation Personal Invitation for Keynoters + Invited Guests	Hotel / Pension Location t.b.a.
18.05.2012	11:00- 12:00	Arrival & Registration of Presenters + Participants Logistic infos see at [http://GDI-SN.blogspot.com]	[PRE-INFORMATION]
	12:00	OPENING of GI2012-ODP	Location t.b.a.
	12:30	Session of 1 (Keynote by PSI & Discussion)	
	13:00	Session 2 (t.b.a.)	
	14:00- 15:00	Break for Lunch & Discussions	
	15:00	Session 3 (Keynote by FOSSGIS/OSM & Discussion)	
	15:30	Session 4 (t.b.a.)	
	16:30- 17:00	Break for Coffee & Discussions	
	17:00	Session 5 (Keynote by OSGeo & Discussion)	
	17:30	End of Session & Relaxing / Hotel accommodations	
	19:00 	[INVITATION TO A SOCIAL "Get together" EVENT] [Panorama-Restaurant @ BOWLING Arena]	[GI2012-BOW-CUP] [BOWLING ARENA @ GMAP]
18.05.	22:30	End of Day 1	
19.05.	08:00	Registration at GI2012-Location	Location t.b.a.
	09:00	Session 6 (Keynote by OGC & Discussions)	
	09:30	Session 7 (Open Education, Innovation & Research)	
	10:30- 11:00	Coffee-Break & Discussions	
	11:00	Session 8 (OpenGOV & OpenData Challenges in EBR)	
	12:00	Discussion & Final Conclusions for OGD-Communities	
19.05.	13:00	Closing of the Gl2012-X-border-ODP-Forum	
19.05.	1	Cultural Event (OpenAIR Dixieland Jazz-Festival etc.)	Dresden-City
20.05.		Social Events in DD or PRAHA Workshops > 13:00	Dresden >>> PRAHA
21.05.	12:00	Registration at FOSS4G-Central+East-Europe	PRAHA > CVUT

NEXT IMPORTANT DEADLINES

FOSS4G-CEE-Conference & Workshops

31.03.2011	Final Title & Abstract delivery of Präsentation and/or Poster proposals (Template.DOC to be used)!	
10.04.2011	Registration FORM for passive participants will be available for registration and social events!	
14.04.2011	Information for Keynoters + Authors & preliminary Gl2012-X-border-ODP-Programme (DRAFT)	
23.04.2011	Summary delivery by Authors (Summary template.doc to be used & sent by [mailto:Gi2012@IGN-SN.de]	
10.05.2011	Präsentation (PPT) delivery by keynoters & presenters to be sent by authors [mailto:GI2012@IGN-SN.de]	

PRAHA > CVUT





GI2012 - Open Data Policies

Digital GeoINSPIRE'd Europe 2020

(OpenDataPolicies < GIS-Forum + PreWorkshop > FOSS4G-CEE)



GI2012 - PROGRAMME COMMITTEE:

- Chairs: Doz. Dr. F. HOFFMANN (DE) & Dr. K. CHARVAT (CZ)
- Members: Dr. J. BLACHOWSKI (PL), Dipl.Ing. J. CEPICKY (CZ), C. CORBIN (UK), Dr. J. FURDIK (SK),
- Dr. P. KUBICEK (CZ), Dipl.Ing. W. MAYER (AT), Dipl.Ing.T. MILDORF(CZ), Prof. Dr. V. PISARENKO (RU)
- Prof. Dr. S. KLOSS (DE), Dr. K.-D. MICHAEL (DE), Prof. Dr. I.ROCH (DE).

DETAILED INFORMATION AND PROGRAMME UPDATES:

- IGN [http://GDI-SN.blogspot.com] + CCSS [http://www.CCSS.cz] + FOSS4G-CEE [http://FOSS4G-CEE.org]
- SOCIAL NETWORKS [INSPIRE-FORUM] + [FACEBOOK] + [LINKEDIN] + [TWITTER]

KEYNOTES are planned by experts from PSI, OSM, OSGeo and OGC communities!

FINAL DEADLINE OF CALL FOR PROPOSALS: 31.03.2011, latest: 10.04.2012!

- Abstracts/summaries of keynotes, papers (and/or posters) and presentations to be sent by EMAIL to:
 - Mailto:GI2012@IGN-SN.de
- Information about selection for the Programme AGENDA will be sent to authors until: 14.04.2011!
- Any other information requests should be sent to:
 - Mailto:info@GDI-SN.de

ABSTRACT TEMPLATE FORMAT: compatiple with MS-Office.**DOC**

- Max. 200 Words including title, keywords, links and and contact Infos (the DOC template must be used!)
- ABSTRACT TEMPLATE for download: [http://www.ign-sn.de/GI2012/GI2012+abstract+name.doc]
- All abstracts sent just-in-time will be included into registered GI2012-PROCEEDINGS
- The Programme committee will give selection priority to proposals containing not yet published research and developments on actually on-ging OpenGOV, OpenDATA, OpenSTANDARD applications for spatial planning, environmental protection & innovative OpenSDI/GDI portals at local, regional, national levels
- Authors selected for Presentation should deliver an extented SUMMARY.DOC page(s) until: 23.04.2012!

SUMMARY TEMPLATE FORMAT: compatible with MS-Office.**DOC**

- Extended summary text should have min. 1 text page but not more than 3 text pages (graphics included)
- SUMMARY (incl. abstract) TEMPLATE: [http://www.ign-sn.de/GI2012/GI2012+summary+name.doc]
- All summaries sent just-in-time are to be included into CDROM of GI2012-PROCEEDINGS
- Authors sending their presentation are confirming that it is original, except for quotations from or links to other sources, OPEN for publication on the WEB, and that the paper does not infringe any copyrights, trademark rights, or other rights of third parties.

TEMPLATE FORMAT FOR PRESENTATIONS: MS-Office.PPT

- Authors are free using their own PPT design (keynoters/presenters: max. 30 min / 15 min incl. discussion)!
- The PPT presentation time is limited by final Programme AGENDA! PPT to be delivered latest: 10.05.2012!
- All PPT's sent just-in-time will be included as protected (!) PDF into the proceedings CDROM or in WEB
 - We are looking forward meeting you and the OpenPSI, OSGeo, OSM, OpenGOV/DATA, OpenINSPIRE communities of Central and Eastern EUROPE of REGIONS in DRESDEN (& following-up in Praha/CZ)!

Dresden & Praha, March 1st, 2012

IGN e.V. (Dresden) & CCSS (Praha)